Infrastructure Projects:

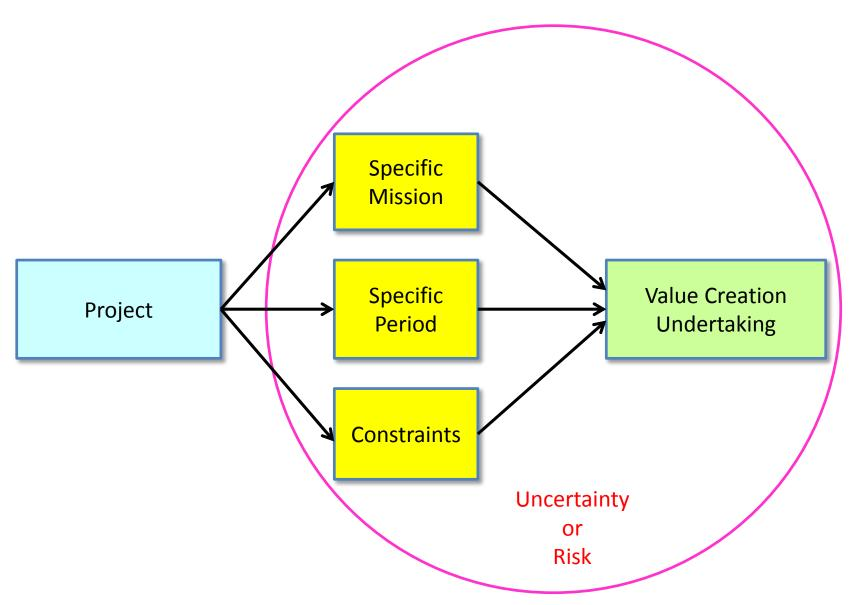
Risk Response Planning, Tools & Monitoring

December 21, 2016

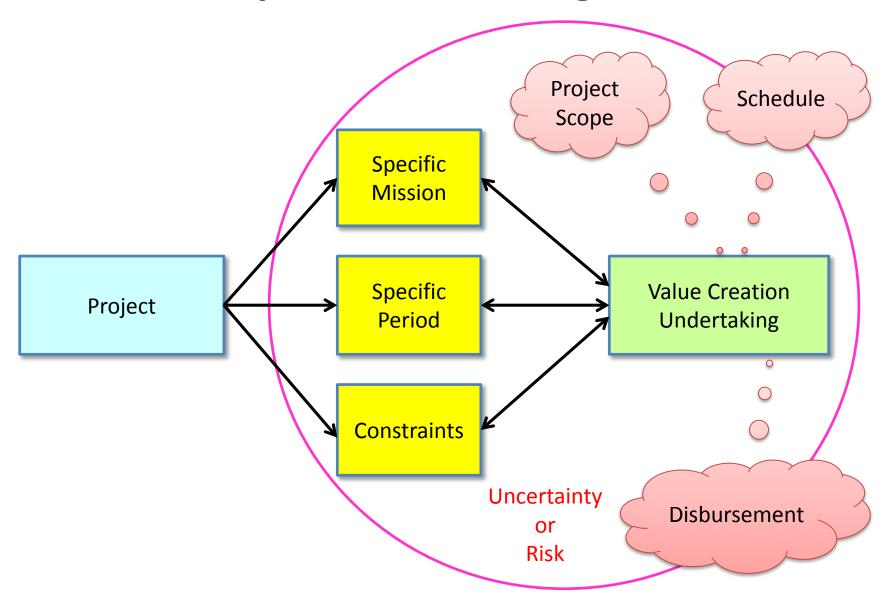
Mr. Toshio Fujinuma

JICA Expert of Dawei Project

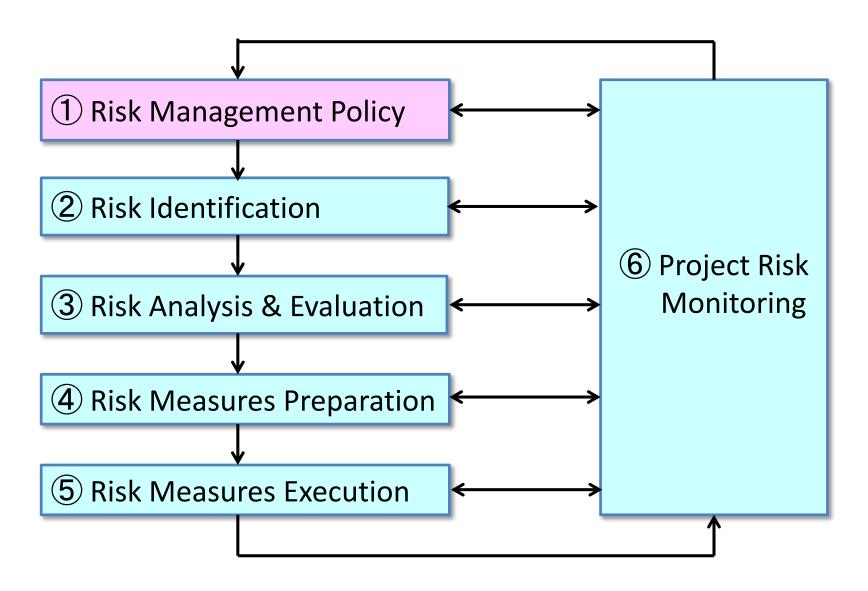
What is a "project"?



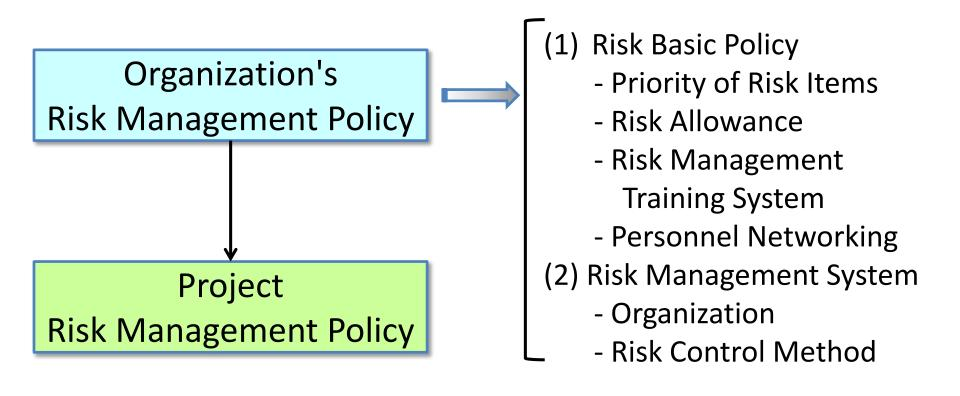
Basic Project Monitoring Indicators



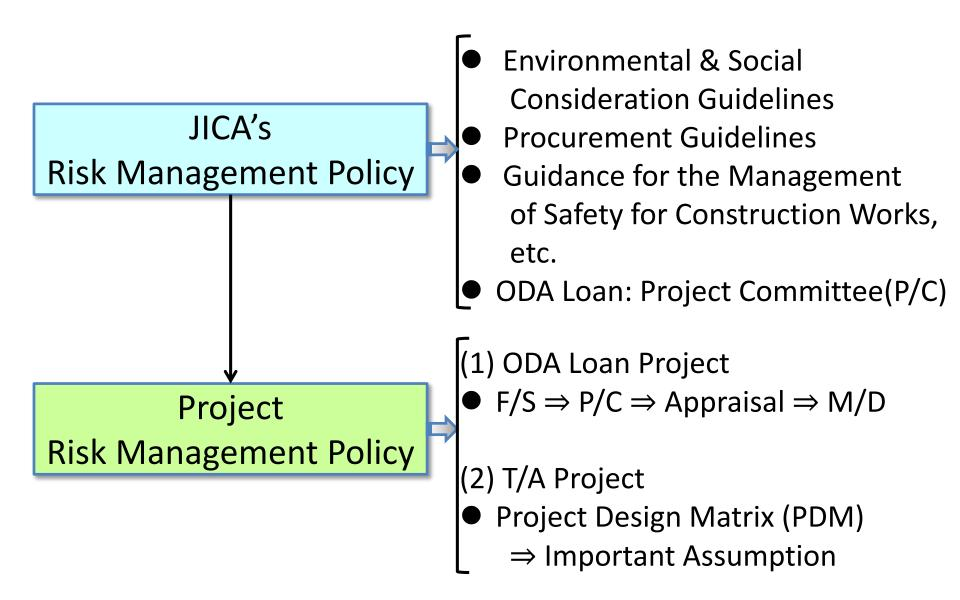
Risk Response Planning Process



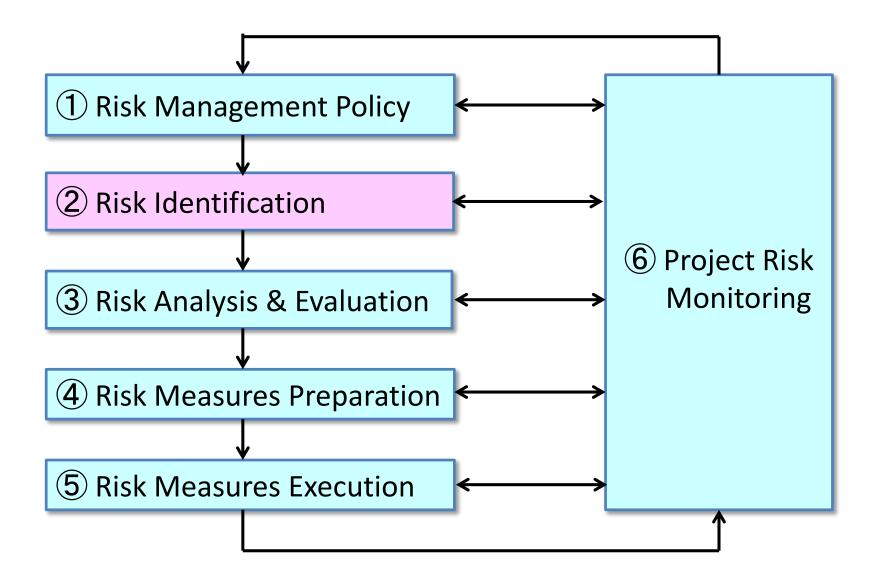
1) Project Risk Management Policy



Examples of JICA's Project Risk Management Policy



Risk Response Planning Process



2 Project Risk Identification

Methodology

- ① Checklist (➤World Bank ORAF)
- ② 6W1H Analysis
- 3 Brainstorming
- 4 Tree Analysis
- (5) Interview
- **6** Documentary Review
- (7) Delfi Method
- 8 Site Observation
- 9 DAC 5 Evaluation Criteria
- ① Logical Framework or Logframe (➤JICA PDM)

Project Risk Identification

Classification of World Bank ORAF

- 1. Stakeholder Risk
- 2. Operating Environment Risk
 - (1) Country risk
 - (2) Institutional risk
- 3. Implementation Risk
 - (1) Capacity risk
 - (2) Governance risk
 - (3) Fraud and corruption risk
- 4. Project Risk
 - (1) Design risk
 - (2) Safeguard risk
 - (3) Program and donor risk
 - (4) Delivery quality risk

DAC 5 Evaluation Criteria

Evaluation Criteria	Remarks
Relevance	Degree of compatibility between the development assistance and priority of policy of the target group, the recipient, and the donor.
Effectiveness	A measure of the extent to which an aid activity attains its objectives.
Efficiency	Efficiency measures the outputs qualitative and quantitative in relation to the inputs.
Impact	The positive and negative changes produced by a development intervention, directly or indirectly, intended or unintended.
Sustainability	Sustainability is concerned with measuring whether the benefits of an activity are likely to continue (after donor funding has been withdrawn). Projects need to be environmentally as well as financially sustainable.

Narrative Summary	Objectively Verifiable Indicators	Means of Verification	Important Assumption / Risk
Overall Goal (Impact)			
Project Purpose (Outcome)			
Outputs			
Activities	Inpu	its	
Activities	The Japanese Side	The Recipient Side	
			Preconditions

Narrative Summary	Narrative Summary Objectively Verifiable Indicators		Important Assumption / Risk
Overall Goal (Impact) Long-term development effects	Criteria to measure achievement toward the overall goal	Information sources for the indicators at left	Conditions required for the project effects to be sustainable
Project Purpose (Outcome) Direct effects of the project	Criteria to measure achievement toward the project purpose	Information sources for the indicators at left	Factors which must be met so that the project can contribute to the overall goal
Outputs Facilities, goods and services produced by the project	Criteria to measure achievement toward the outputs	Information sources for the indicators at left	Factors which must be met so that the project can contribute to the project purpose
Activities	Inpu The Japanese Side	The Recipient Side	Factors which must be met so that the project can produce outputs
Project activities to produce the outputs	Resources to be used for production of outputs	Resources to be used for production of outputs	Preconditions Factors to be met to carry out the activities

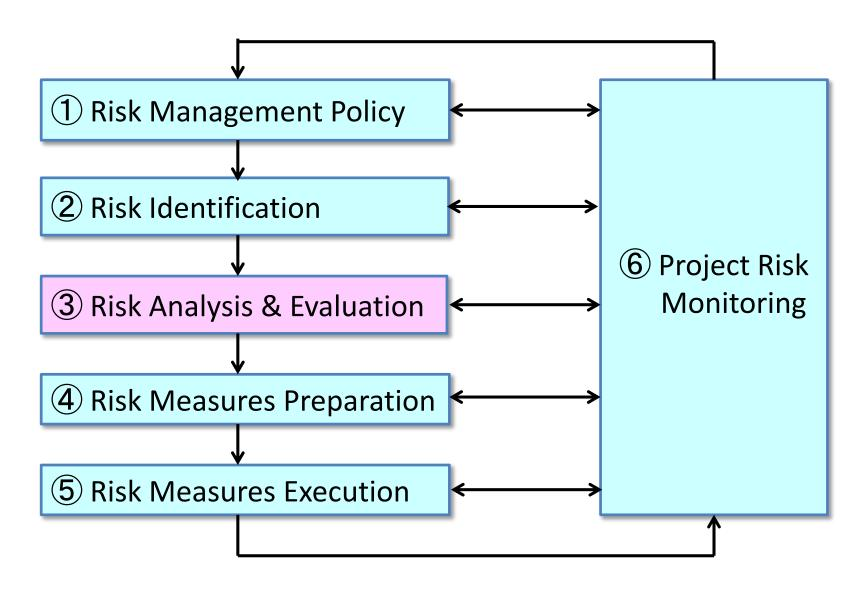
 The Project Design Matrix (PDM) is a summary table which describes the causal relationships between four levels:

Overall goal > Project purpose > Outputs > Activities

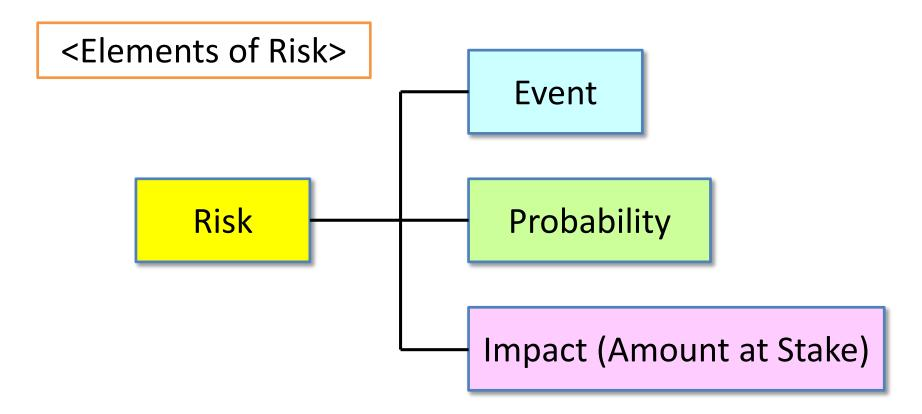
- PDM also refers to as vertical logic.
 - ➤ The combination of these four levels and *important* assumptions systematically shows both the purpose of this project and the necessities for the achievement of project purpose and overall goal.

Narrative Summary	Objectively Verifiable Indicators	Means of Verification	Important Assumption / Risk
Overall Goal (Impact)	Criteria to measure achievement toward	Information sources for the indicators at	Conditions required for the project effects
Long-term development effects	the overall goal	left	to be sustainable
Project Purpose	Criteria to measure	Information sources	Factors which must
(Outcome)	achievement toward	for the indicators at	be met so that the
Direct effects of the project	the project purpose	left	project can contribute
			to the overall goal
Outputo	Criteria to measure	Information sources	Factors which must
Outputs ——	achievement toward	for the indicators at	be met so that the
Facilities, goods and	the outputs	left	project can contribute
services produced by the			to the project purpose
project			
	Inpu	ts	Factors which must be
Activities	рс		met so that the project
Activities ——	The Japanese Side	The Recipient Side	can produce outputs
	The supulices state		
Project activities to produce	Resources to be used	Resources to be	Preconditions
the outputs	for production of outputs	used for production	Factors to be met to
		of outputs	
			carry out the activities

Risk Response Planning Process

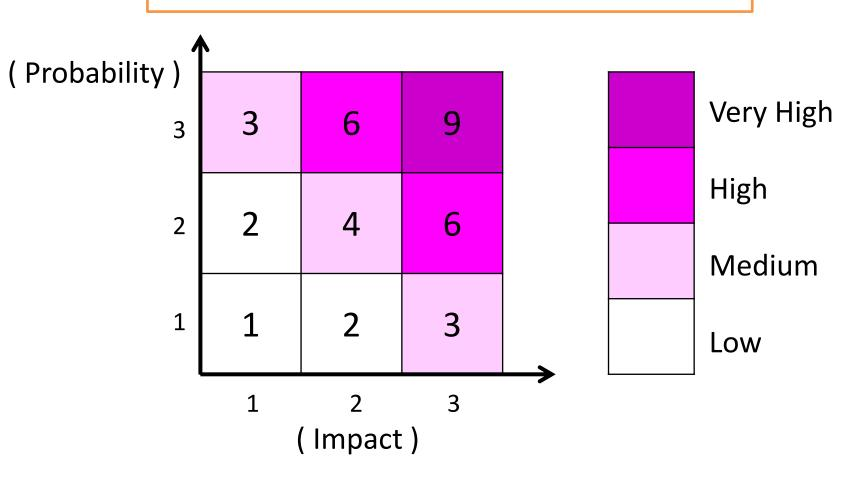


3 Risk Analysis and Evaluation

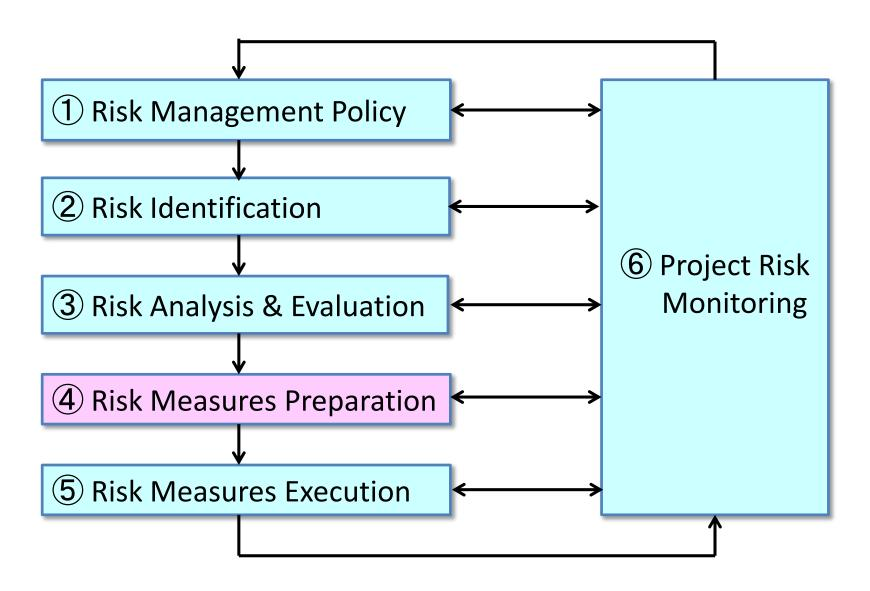


(3) Risk Analysis and Evaluation

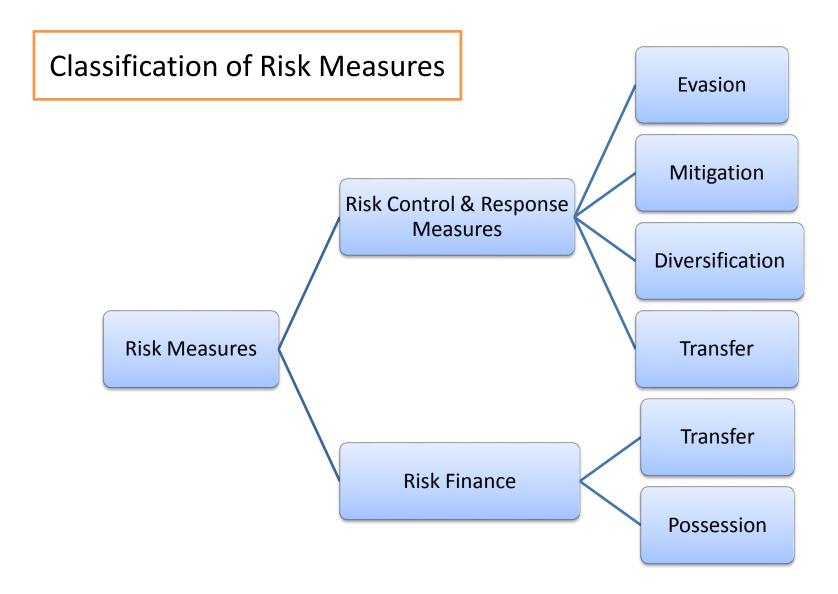
Example of Risk Probability-Impact Matrix



Risk Response Planning Process



4 Risk Measures Preparation

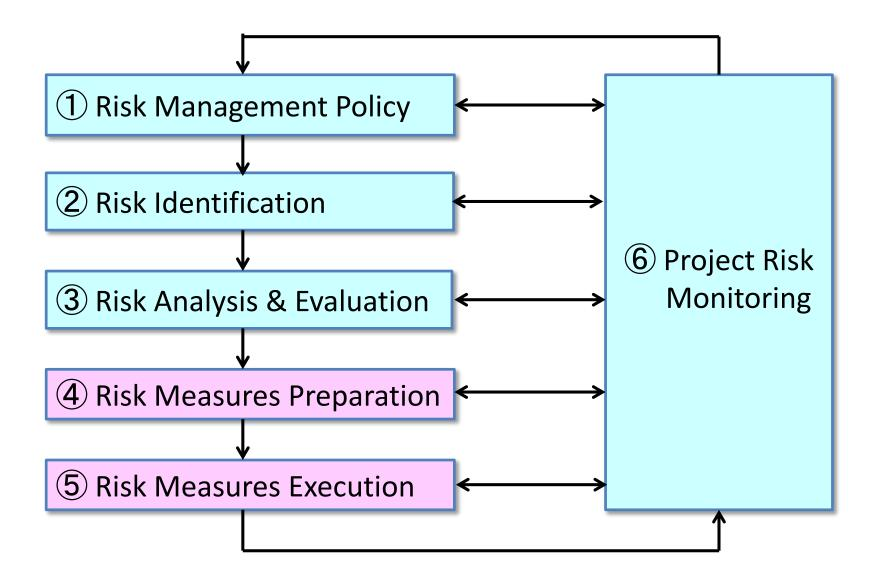


Example of Risk Management Framework

	Risk Event	ent Cause		Rating			Control	Response	Org. in
No.			Influence	Probability	Impact	Risk Evaluation	Measures	Measures	Charge

	Risk Event		Rating		Control and Response Measures	Org. in Charge
No.		Probability	Impact	Risk Evaluation		

Risk Response Planning Process

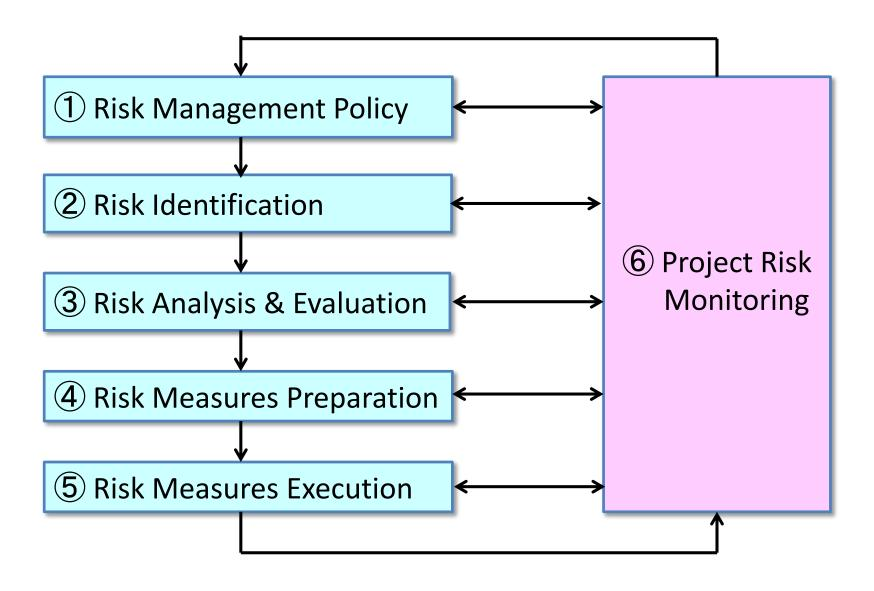


4 & 5 Risk Measures Preparation and Execution

<Examples of Tools for Risk Measures of JICA Projects>

	Prepa	ration	Implem	entation	Operation
	Concept	Design	Procurement	Construction	0 & M
		Environr	mental & Social Cons	ideration Guidelines	
	Gu	idance for Ma	nagement of Safety f	or Construction Work	S
(M/P F/	S D/D	Bidding Documents	Contract Documents	Contract Documents
	SEA IE				
			RAP		

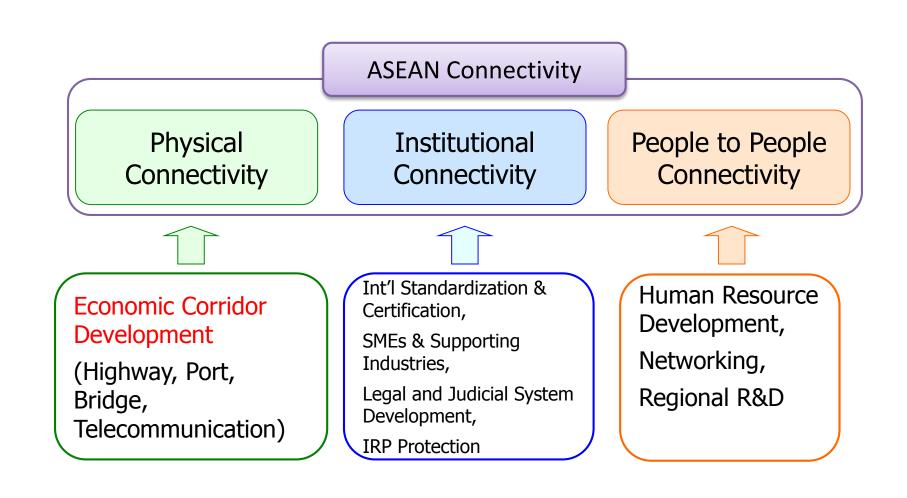
Risk Response Planning Process



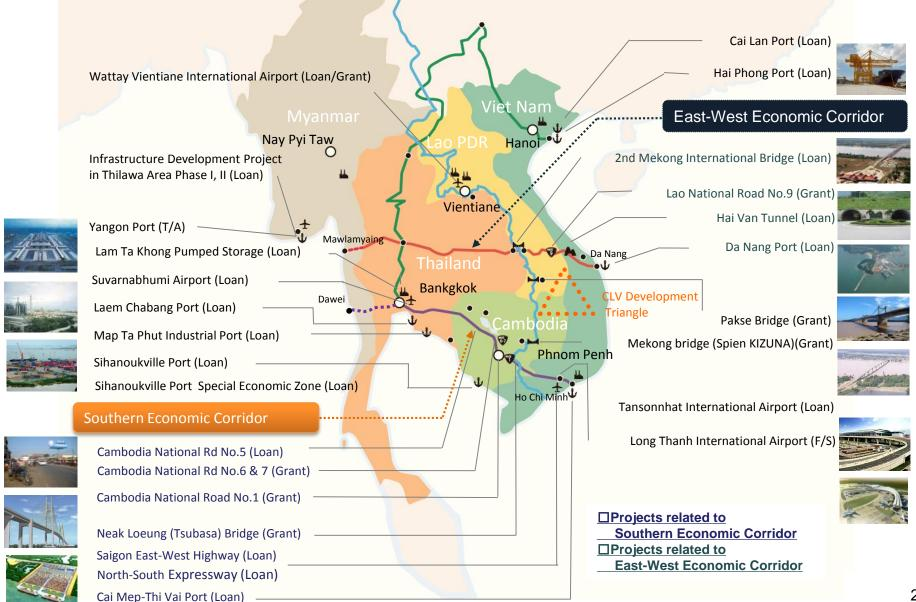
6 Project Risk Monitoring

- Site visit and direct observation
- Stakeholders
- ✓ Contractor
- ✓ Consultant
- ✓ Executing agency, Borrower
- ✓ Mass media
- ✓ Local people, NGO, etc.
- ✓ Other donor agencies
- Natural and Social Situations, etc.
- Basic Project Monitoring Indicators
- ✓ Scope
- ✓ Schedule
- ✓ Disbursement & Project Cost

New Aspects of Project Risk in AEC



JICA's contributions to Physical Connectivity (Transport) in Mekong Region



Case: 2nd Mekong Int'l Bridge Construction Project

ltem	Data at Appraisal Stage
1. Project Scope	(A) Civil Works 1) Main bridge: Length 1,200 m, Width 12 m, 2 lane 2) Approach Bridge: (Lao) 200 m (Thai) 250 m 3) Connecting Road: (Lao) 2.0 km (Thai) 1.7 km 4) Border Facilities: Both in Thai and Lao side 5) Change-over Facilities: Thai side (B) Consultant Services (1,111.5 M/M)
2. Project Period	Dec. 2001 – Jun. 2006 (55 months)
3. Traffic Demand	Traffic estimation in 2009 (Traffic on both ways, vehicle/day) <truck> 517 <bus> 117 <car> 225 <total> 859</total></car></bus></truck>
4. Relocation of Local Residents	12 families
5. Project Cost	10,136 million Yen (Lao: 4,991 Thai: 5,145)
6. Loan Amount	8,090 million Yen (Lao: 4,011 Thai: 3,977)
7. Executing Agency	(Lao) MPWT (Thai) DOW
8. Borrower	(Lao) Lao PDR (Thai) Kingdom of Thailand

Exercise: Risk Control & Response Planning on 2nd Mekong Int'l Bridge Project

- Please discuss and consider the risk of the Project.
- Then, please make the Project Risk Management Framework.

Project Risk Management Framework

	Risk Event	Rating			Control and Response	Org. in
No.		Probability	Impact	Risk Evaluation	Measures	Charge

<Note>

(1) Probability: 1 (Low) 2 (Middle) 3 (High)

(2) Impact: 1 (Low) 2 (Middle) 3 (High)

(3) Risk Evaluation: 1-2 (Low) 3-4 (Middle) 6 (High) 9 (Very High)

	Risk Event	Rating			Control and Response	Org. in
No.		Probability	Impact	Risk Evaluation	Measures	Charge

Exercise: Risk Response Planning on 2nd Mekong Int'l Bridge Project

➤ Please see the summary of the Expost evaluation report of the project, and continue our discussion.

New Aspects of Project Risk in AEC: Risk ⇒ Opportunity

- ➤ Roas are major mode of transport. In most DMCs, roads and highways carry more than 80% of passenger kilometers and a significant percentage of freight ton kilometers.
- ➤ Roads are multifunctional. They provide the infrastructure for private passenger transport, public transport, goods transport, commercial road haulage services, and emergency services (e.g., ambulances, police vehicles, and fire trucks).
- ➤ Roads provide convenient rights of way for electricity, gas, water, drainage systems, and telecommunications.
- Road transport is pivotal to development.
 - ✓ It connects people to resources and opportunities.
 - ✓ It enables diversification of production, links resources and markets, stimulates trade and, in the process, boosts economic growth.
 - ✓ It catalyzes access to employment opportunities as well as to educational, health, and agricultural services

Exmaple: Roadside Station in Japan

- > Traditional road construction and improvement policy
 - ⇒ Smooth traffic circulation
- Development of highway network
 - ⇒ Long distance driving
- Motorization
 - ⇒ Woman drivers, aged drivers
- > Improvement for road safety
 - ⇒ Necessity of resting facilities for drivers
- Trunk Highway
 - ⇒ "Service Area", "Parking Area" (Opening 24 hours)
- Ordinary National Highway
 - ⇒⇒⇒ "Roadside Station" ("Michi-no-Eki") (Opening 24 H)

What is a "Roadside Station"?

- "Roadside Station" was launched 20 years ago to create a safe, comfortable road traffic environment, and unique, lively spaces that showcased the uniqueness and individuality of a region.
- "Roadside Station" is established by a city, town or village and has been registered with the Ministry of Land, Infrastructure, Transport and Tourism (MLIT) Road Bureau.

Basic Functions of Roadside Station



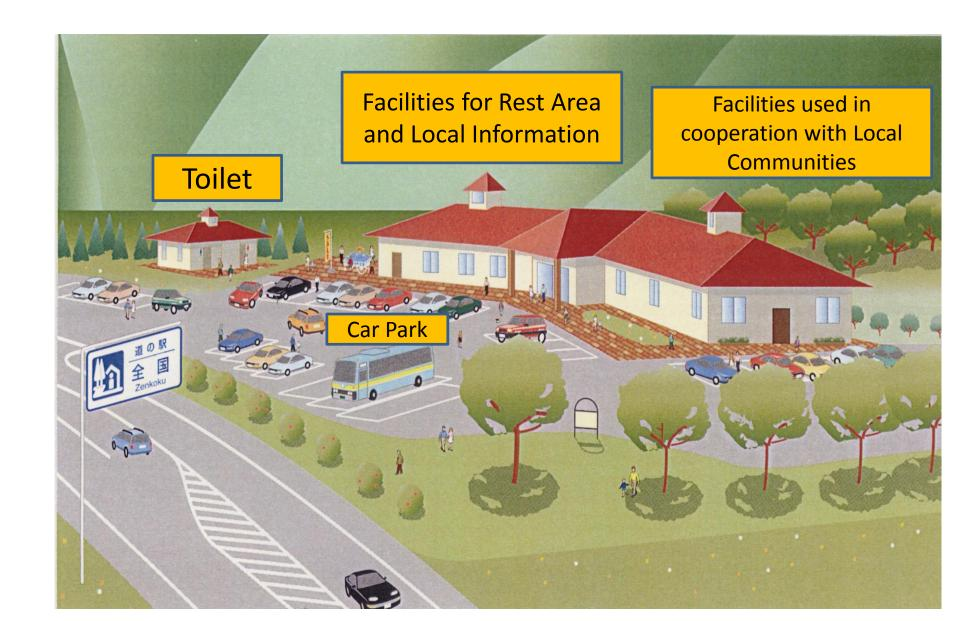
A "Roadside Station" has three distinct features:

"Refreshing" – Rest facilities that include free 24-hour parking and restrooms.

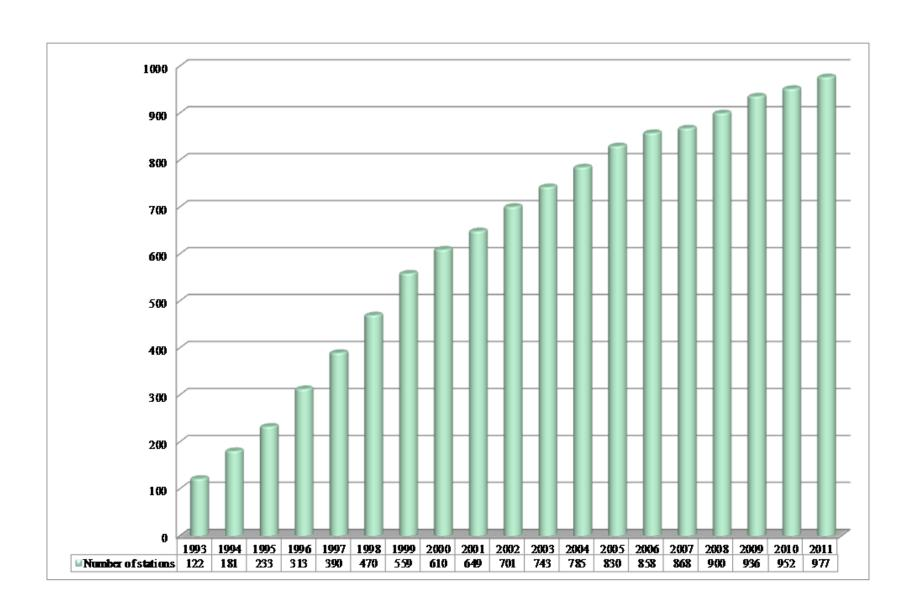
"Information" – Where road, tourist and emergency care information is readily available

"Community" – Regional cooperation where cultural centers, tourist attractions, recreation and other local development facilities promote interaction with the region.

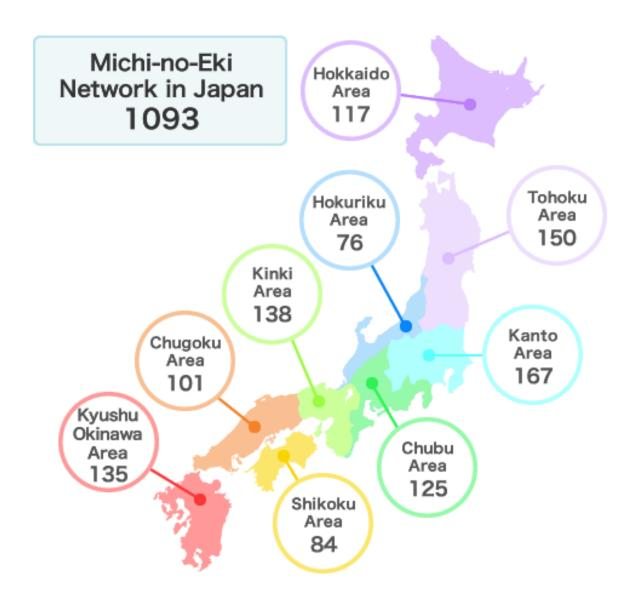
Basic Facilities of Roadside Station



Changes in the Number of Designated Roadside Stations



Roadside Station Network



Thank you very much for your kind attention and cooperation.